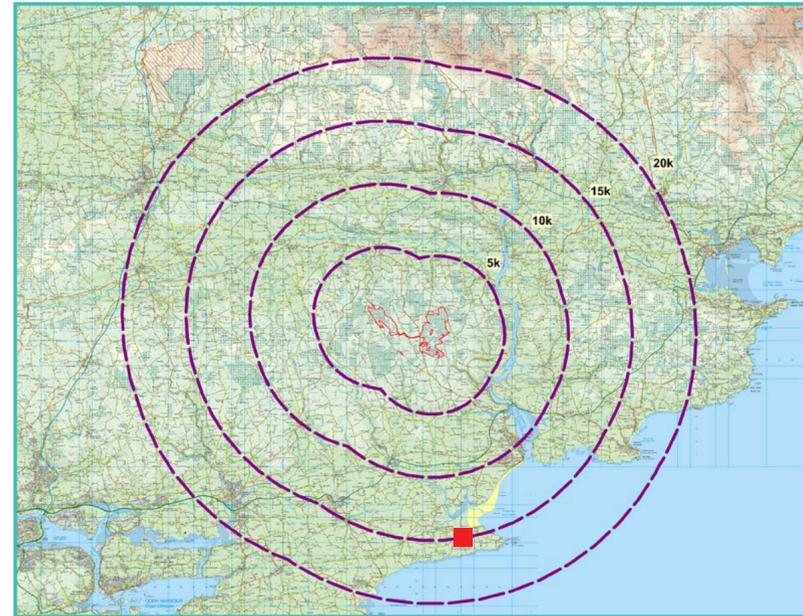


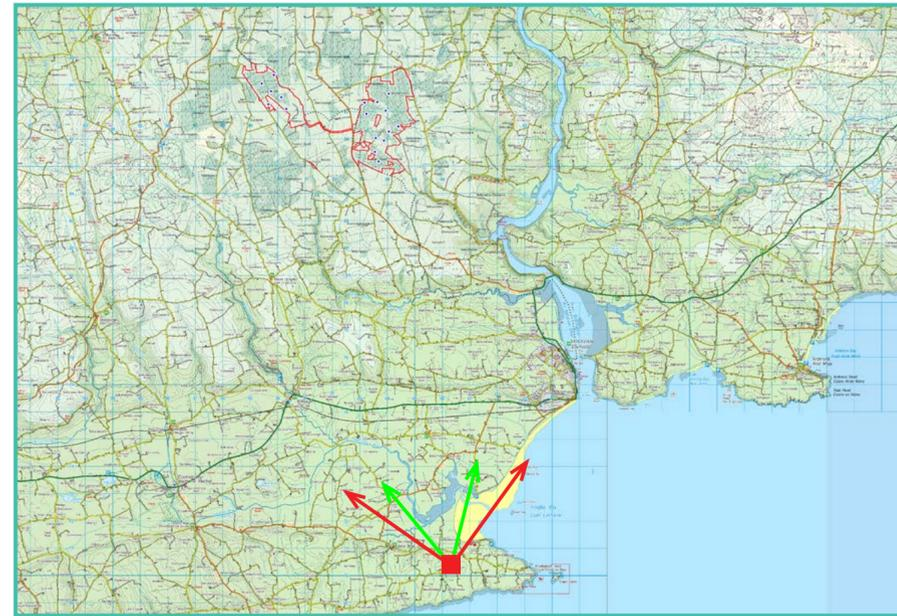
## Photomontage 9

**View Point:** View from Cork Scenic Route S47 on L-3819-65 local road in the townland of Ballypherode, approximately 15.07 km south of the of the nearest turbine

View point grid reference	206,190(E); 70,306(N)
Date of image taken	12.03.2019
Time of image taken	10:04am
View point elevation	50m
Angle of Views	90° / 53.4°
View Direction (Image Centre)	350°
Horizontal extent of proposed turbines	15°
Distance to nearest proposed turbine	15.07km (T10)
Number of proposed turbines visible	17/17
Turbine Hub Height	93.5m
Turbine Tip Height	150m
Turbine Rotor Diameter	113m
Camera	Canon EOS 600D with 1.5x sensor
Lens	35mm prime. Equivalent zoom range 52.5mm
Tripod	Manfrotto 190X extended to approx 1.65m.
Map Licence	©Copyright of Ordnance Survey Ireland. All Rights Reserved; License No: AR 0021819



View point relative to 20km radius.



View point relative to wind farm site (core boundary outlined in red).



Detail of view point location.

## Map Legend

Area shown in 90-degree view



Area shown in 53.5-degree view



View point



Site Boundary



## Wireframe Legend

Proposed Wind Farm in Blue

Permitted Wind Farms in Pink

Existing Wind Farms in Grey

## Prepared by

MKO  
Planning & Environmental Consultants  
Tuam Road, Galway.



Tel: (091) 73 56 11  
E-mail: info@mkoireland.ie  
Website: www.mkoireland.ie

90 - Degree View Extent

Key image at 120 degrees



53.5-Degree View Extent




Matching wireframe





Matching wireframe



Proposed Photomontage at 53.5 degrees with Cumulative



Matching wireframe

Proposed Lyrenacarriga Wind Farm

Existing Barranafaddock Wind Farm

16 13 14 15 12 17

5 2 9 10 11 3 8 7 4 1 6

